MID DEVON HIGHWAYS AND TRAFFIC ORDERS COMMITTEE

15 October 2019

Present:-

Devon County Council:-

Councillors R Radford (Chair), J Berry, C Slade, M Squires and N Way

Mid Devon District Council

Councillor L Cruwys

* 41 Minutes

RESOLVED that the minutes of the meeting held on 18 February 2019 be signed as a correct record.

* 42 Election of Chair and Vice-Chair

RESOLVED that Councillors Radford and Berry be elected Chair and Vice-Chair respectively for the ensuing year.

* 43 Items Requiring Urgent Attention

There was no matter raised as a matter of urgency.

* 44 <u>Highway Asset Management / Doing What Matters</u>

The Chief Officer for Highways, Infrastructure Development and Waste gave a presentation which covered: the Annual Programme for 2019-20 (Capital Works); Design/Delivery; Cyclical Works; Programmes; and Doing What Matters.

Doing What Matters was a different approach from a largely data-led process to a more stream-lined pragmatic system-thinking approach for highways maintenance. Members welcomed the approach with an emphasis on local Member and Neighbourhood Highways Officer input.

There followed discussion with Members and Officers around gully cleaning, data, and programme works for the Parishes, which the Highways Programme Officer undertook to circulate to Members. An interactive map showing current and planned roadworks was available at https://roadworks.org/.

An invitation was extended to Members to visit the Doing What Matters team in Okehampton.

[N.B. Presentation attached]

* 45 Highways Permit Scheme

The Committee received a presentation from the Assistant Project Manager on a proposed permit scheme for approving works on the highway and the introduction of statutory regulations. The presentation covered:

- the current noticing system for informing the County Council as Highways Authority of proposed road works;
- the Council's statutory duty to co-ordinate works and reduce disruption;

- the requirement for all local authorities to consider introducing a scheme by April 2020;
- the project timeline;
- the scope covering all statutory undertakers and DCC Highway works and in phase 2 all other privately licensed works;
- types of highway works included in the proposed scheme;
- · permit discounts available for recommended good practice; and
- range of conditions.

Discussion points with the Officers included:

- that retrospective permits could be applied for in emergency situations, e.g. gas or water leaks;
- the problem with redundant road signs left on roadsides after works had been completed and whether fixed penalty notices could be issued;
- the proposed timeline included a period for consultation before 'going live' in March 2020;

[N.B. presentation attached and additional information on the Scheme is available at: www.devon.gov.uk/workspermit-scheme]

* 46 Delegated Powers

The Committee noted the Report of the Chief Officer for Highways, Infrastructure Development and Waste (HIW/19/79) on action taken in consultation with the Chair and Local Members under Delegated Powers.

* 47 <u>Petitions/Parking Policy Reviews</u>

There was no current petition for a parking review from a member of the public relating to Mid Devon.

*DENOTES DELEGATED MATTER WITH POWER TO ACT

The Meeting started at 10.30 am and finished at 11.58 am



Asset Management Update

- Annual Programme for 19-20 Capital Works
- Design/Delivery
- Cyclical Works
- Programmes
- Doing What Matters

Devon Highway

Scheme Selection

WDM Carriageway Financial Model Uses road condition data to predict future budget requirements Neighbourhood Teams Asset Intelligence Available Capital Funding Local knowledge . Road condition (RCI) data DfT grant allocation. · Member/parish/resident input · Pothole cluster data Incentive and challenge funding · Customer complaints/inquiries Complimentary RCI data Additional one-off funding Defect/damage inquiries Carryover from previous years Carriageway Structural SCRIM. Maintenance Budget Deflectograph Allocation Historical spending allocations Development of the Forward Programme Scheme Selection

Annual Plan 19-20 – Crediton



<u>Programme</u>	<u>Scheme</u>	<u>Procurement</u>
	A377 - Chaffcombe Lane to A3072 - Copplestone CP	TMC
Surfacing	A377 Jubilee Terrace Copplestone	TMC
	C666 - UNNAMED - Cheriton Bishop CP	OTHER
	C666 - UNNAMED - Crediton Hamlets CP	TENDER
o	U2801 - THREE GATES - Crediton Hamlets CP	TENDER
Page	U2802 - Ford Hill - Crediton Hamlets CP	TENDER
ω	U2803 - Woodland Hill - Crediton Hamlets CP	TENDER
	U2804 - Woodland Head - Crediton Hamlets CP	TENDER
Surface Dressing & Micro Asphalt	U2806 - Medland Lane - Cheriton Bishop CP	TENDER TENDER
	U2816 - UNNAMED - Crediton Hamlets CP	TENDER
	U2904 - UNNAMED - Crediton Hamlets CP	TENDER
	U3608 - UNNAMED - Cheriton Bishop CP	TENDER TENDER
	U3609 - UNNAMED - Hittisleigh CP	TENDER 4
	A377 Exeter Road Crediton	TENDER

Annual Plan 19-20 – Crediton Cont.



Prog	<u>gramme</u>	<u>Scheme</u>	<u>Procurement</u>
		C665 - Unnamed - Crediton Hamlets	TMC
Pa	Patching	U2814 - Colebrooke to North Down - Colebrooke CP	TMC
ge 4	Patching	C666 - UNNAMED - Cheriton Bishop CP	OTHER
•	Footways	U1719 Waresfoot Drive, Crediton CP	TMC
	Drainage	A3072 Mill Street Crediton CP	TMC
High Eristian Surfacing	A3072 - COMMERCIAL ROAD - Crediton CP	OTHER	
	High Friction Surfacing	A3072 - WELLPARKS HILL - Crediton CP	OTHER

Annual Plan 19-20 – Cullompton & Bradninch



<u>Programme</u>	<u>Scheme</u>	<u>Procurement</u>
	C70 - HELE ROAD - Bradninch CP	OTHER
Surfacing	C70 - FORE STREET - Bradninch CP	TMC
	C71 West End Road, Bradninch	OTHER
	C71 Unamed, Bradninch	OTHER
Page	C186 - UNKNOWN - Butterleigh CP (Merged)	TENDER
QJ	W316 Bradninch	TENDER
Surface Dressing & Micro Asphalt	W704 Mortimers Lane Blackborough	TENDER
	W712 - Wressing - Kentisbeare CP	TENDER TENDER
	W719 - UNNAMED - Kentisbeare CP	TENDER
Patching	W425 - MILLENNIUM WAY - Cullompton CP	TNAC
	W722 - UNNAMED - Kentisbeare CP	TMC EM
	C243 - Stag Corner - Cullompton CP	OTHER 4

Annual Plan 19-20 – Cullompton & Bradninch Cont.



<u>Programme</u>	<u>Scheme</u>	<u>Procurement</u>
	B3181 - Fore Street - High Street - Cullompton CP	OTHER
	W406 Manning Avenue, Cullompton CP	TMC
	B3181 Fore Street, Cullompton CP	TMC
	W501 St Georges View, Cullompton CP	TMC
Page	C29 Tiverton Road, Cullompton CP	TMC
ge 6	B3181 Station Road, Cullompton CP	TMC
	B3181 Willand Road, Cullompton CP	TMC
Footways	W421 Head Weir Road, Cullompton CP	TMC
	W421 Ash Drive, Cullompton CP	TMC
	W421 Oak Drive, Cullompton CP	TMC
	W607 College Road, Cullompton CP	TMC
	W670 Forge Way, Cullompton CP	TMC
	W417 Rivermead, Cullompton CP	TMC
	W417 Chestnut Avenue, Cullompton CP	TMC

Annual Plan 19-20 – Cullompton & Bradninch Cont.



Program	<u>ıme</u>	<u>Scheme</u>	<u>Procurement</u>	
		W416 Knightswood, Cullompton CP	TMC	
	W507 New Street, Cullompton	TMC		
		C329 Crow Green, Cullompton CP	TMC	
_		C329 Crow Bridge, Cullompton CP	TMC	
Page		W406 Manning Avenue, Cullompton CP	TMC	
e 7	Footways Cont	W406 Spicer Close, Cullompton CP	TMC	
	Footways Cont.	W592 Clover Drive (including Tanners Close & Weavers Walk), Cullompton CP	TMC	
		W593 Spindlebury, Cullompton CP	TMC	\leq
	W590 Swallow Way, Cullompton CP	W590 Swallow Way, Cullompton CP	TMC	Minute
	W594 Goldfinch Grove, Cullompton CP	TIVIC		
		W596 Starlings Roost, Cullompton CP	TMC	tem
		W597 Chaffinch Drive (Including Dove Close and Robin Close), Cullompton CP	TMC	⊃ 4

hwayinute Item 4.

Annual Plan 19-20 – Cullompton & Bradninch Cont.

	<u>Programme</u>	<u>Scheme</u>	<u>Procurement</u>
	ည် စ Drainage	W1223 Westfield Road Bradninch CP	TMC
		C70 Padbrook Hill Cullompton CP	TMC
		C70 Padbrook Hill Cullompton CP	TMC

Annual Plan 19-20 – Creedy, Taw & Exe



<u>Programme</u>	<u>Scheme</u>	<u>Procurement</u>
	C480 - UNNAMED - Lapford CP	TENDER
	C621 - Eastington Hill - Morchard Bishop CP	TENDER
	C716 - UNNAMED - Morchard Bishop CP	TENDER
	C724 - RIXEY LANE - Morchard Bishop CP	TENDER
D	R8104 - RODGEMONTS LANE - Chawleigh CP	TENDER
Page	R8300 - SHOOTING LANE - Chawleigh CP	TENDER
© Surface Dressing & Micro Acabelt	R8301 - TO SOUTHCOTT - Chawleigh CP	TENDER
Surface Dressing & Micro Asphalt	U1403 - UNNAMED - Down St. Mary CP	TENDER
	U1410 - UNNAMED - Down St. Mary CP	TENDER TENDER
	U1503 - UNKNOWN - Sandford CP	TENDER
	U1506 - CHAFFCOMBE LANE - Down St. Mary CP	
	U1604 - UNNAMED - Sandford CP (Merged)	TENDER TENDER
	U1618 - Pidsley Hill - Sandford CP	TENDER
	U601 - UNNAMED - Lapford CP	TENDER

Annual Plan 19-20 – Creedy, Taw & Exe Cont.



<u>Programme</u>	<u>Scheme</u>	<u>Procurement</u>
	U709 - STONE ASH LANE - Morchard Bishop CP	TENDER
	W1001 - UNNAMED - Shobrooke CP	TENDER
Surface Dressing & Micro Asphalt	W1006 - UNNAMED - Upton Hellions CP	TENDER
P	W1007 - UNNAMED - Sandford CP	TENDER
Page	W1008 - Chilton Lane - Cheriton Fitzpaine CP	TENDER
10	A377 Half Moon to Newbridge Hill Newton St. Cyres	TMC
	A377 Sand Down Lane to Pump Street Newton St. Cyres	TMC
Surfacing	C235 Peak Corner Puddington CP	TMC
	C544 Fore Street Morchard Bishop	TMC
	W1130 - Bulland Lane - Puddington CP	OTHER
High Friction Surfacing	A3072 - CREDITON ROAD - Bickleigh CP	OTHER
Footways	C511 Road from Croft Estate to Lamb Inn, Sandford CP	OTHER

Annual Plan 19-20 – Creedy, Taw & Exe Cont.



<u>Programme</u>	<u>Scheme</u>	<u>Procurement</u>
	C31 - OLD BUTTERLEIGH ROAD - Silverton CP (Merged)	TMC
	C475 Kennerleigh Road Sandford	TMC
	C496 Stonewall Lane Sandford	TMC
	C475 Crediton Road Sandford	TMC
P	B3096 Moortown Chawleigh	TMC
Page Potching	U509 - Coldridge to Hobbymoor Cross - Coldridge CP	TMC
Patching	W113 - Greenhill Cross to Puddington - Puddington CP	TMC
	C235 - UNNAMED - Down St. Mary CP	TMC
	C255 MAIN ROAD Shobrooke CP	TMC 5
	C585 UNNAMED Cheriton Fitzpaine CP	TMC TMC
	B3042 CHAWLEIGH Chawleigh	
	R8101 - UNNAMED - Wembworthy CP	TMC E

Annual Plan 19-20 – Creedy, Taw & Exe Cont.



<u>Programme</u>	<u>Scheme</u>	<u>Procurement</u>
	Road from Westway Cross to Southwick Cross	TMC +
70	C641 Orchard House Chapel Hill Cheriton Fitzpaine	TMC
Page	C544 Frost Morchard Bishop CP	TMC
Drainage	A377 Half Moon Newton St. Cyres CP	TMC
	A3072 Coffintree Cross Stockleigh Pomeroy CP	TMC
	C480 Main Street Lapford CP	TMC
	B3137 - Main road - Thelbridge CP	TMC
	A377 - Smallbrook - Newton St. Cyres CP	TMC

Annual Plan 19-20 – Tiverton East



<u>Programme</u>	<u>Scheme</u>	<u>Procurement</u>
Surfacing	C824 - GOLD STREET - Tiverton CP	OTHER
	S3115 - Lea Road - Tiverton CP	OTHER
Surface Dressing & Micro Asphalt	C29 Canal Hill Tiverton	TENDER
Patching	C32 - Saw Mill Cross to Forges Cross - Cullompton CP	TMC
	S2904 - East Manley - Halberton CP	TMC
	W2903 Warnicombe Lane Halberton	TMC
	W402 Lane past Sutton Barton	OTHER S

Annual Plan 19-20 – Tiverton East Cont.



Program	<u>ıme</u>	<u>Scheme</u>	Procurement 3
	Uffculme Road B3440 Outside the Nursery	TMC 4	
	Drainago	A361 Gornhay on the top of the embankment	TMC
Drainage Page 14	C276 Battens Farm Halberton CP	TMC	
	A361 Gornhay Compound	OTHER	
Footways	S3302 Old Road, Tiverton CP	TENDER	
	S3312 Withy Close, Tiverton CP	TMC	
	S3137 Everett Place, Tiverton CP	TMC	
	G178 Follett Road, Tiverton CP	TMC	

Annual Plan 19-20 – Tiverton West



Program	<u>ıme</u>	<u>Scheme</u>	<u>Procurement</u>
		A396 - Exeter Road - Tiverton CP	TMC
	Surfacing	A396 - Oakford Bridge - Bampton CP	TMC
		B3137 Long Drag Hill Tiverton.	OTHER
-		C308 Calverleigh towards Templeton Cross Tiverton CP	TMC
Page		C240 COLEFORD HILL Stoodleigh CP	TMC
15	Patching	C285 - UNNAMED - Morebath CP	TMC
		S1805 - OAK TREE COTTAGE TO A396 - Tiverton CP	OTHER
		S1210 - MARY LANE - Bampton CP	OTHER =
	Drainage	A396 Ashley Recycling Centre	OTHER OTHER
		B3227 Scotts Bampton	TIVIC
Surface	face Ducceing Q Micro Acabalt	C784 North Devon Cottage Road Tiverton	TENDER E
Suriace	Dressing & Micro Asphalt	A396 Exeter Inn To Duvale Wood - Bampton	TENDER 4

Annual Plan 19-20 – Tiverton West Cont.



Program	<u>me</u>	<u>Scheme</u>	<u>Procurement</u>
		S3215 Castle Street, Tiverton CP	TMC 4
		A3126 West Exe North, Tiverton CP	TMC
Page		Tiverton Town Centre Projects	TMC
		S3215 Castle Street, Tiverton CP	TMC
16	Footways	S2613 Palmerston Park, Tiverton CP	TMC
		S3203 Brewin Road, Tiverton CP	TMC
		C824 St Peter Street, Tiverton CP	TMC
		A3126 Westexe North (inc Church Street) Tiverton CP	TMC
		A396 Bolham Road, Tiverton CP	TMC

Annual Plan 19-20 – Willand & Uffculme



Programme Programme	<u>Scheme</u>	<u>Procurement</u>
	Road from Burlescombe cross to Aysford Arms Burlescombe EX167JW	OTHER
Surfacing	C769 - South View Road - Willand CP	OTHER
	S2009 - Brimstone Lane - Burlescombe CP	OTHER
Surface Drossing & Micro Acabalt	B3391 Culmstock Road Hemyock	TENDER
Surface Dressing & Micro Asphalt	B3391 Main road Culmstock CP	TENDER
Page	C261 CLAYHIDON Clayhidon CP	TMC
17	S3906 Uffculme	TMC
	S4127 Hemyock	TMC
Dotobina	B3391 Main road Culmstock	TMC
Patching	S4123 - FOXHILL FARM LANE - Uffculme CP	TMC
	S4206 - UNNAMED - Clayhidon CP	TMC TMC TMC OTHER
	S2009 - Brimstone Lane - Burlescombe CP	OTHER
	S4125 - Tedburrow Lane - Hemyock CP	OTHER

hwayinute Item 4.

Annual Plan 19-20 – Willand & Uffculme Cont.

Popgramme Popgramme	<u>Scheme</u>	<u>Procurement</u>
18	G170 Hemyock Castle Linking Paths, Hemyock CP	TMC
Footways	S4003 Markers Road, Uffculme CP	TMC

Design / Delivery

- Design Options
- Devon Design
- TMC Design
- Framework Design
- Delivery Options
- TMC

Page 19

- Framework (Surfacing/HFS)
- Tender (SD/MA and Footway Slurry)
- Value for Money
- Timing / Resource Availability



Page 20

Delivery Update – Cyclic Works

- Grass Cutting (Visibility Only)
- Nine Gangs

Rural Grass Cutting

Mid May – Mid Oct delivery

Urban grass Cutting Four Cuts (Apr, Jun, July, September)

- **Gullies and GEB**
- Seven Gangs

12 month rolling programme – Parish by Parish

Sept – Nov: Salting Network Priority

Programme currently on schedule



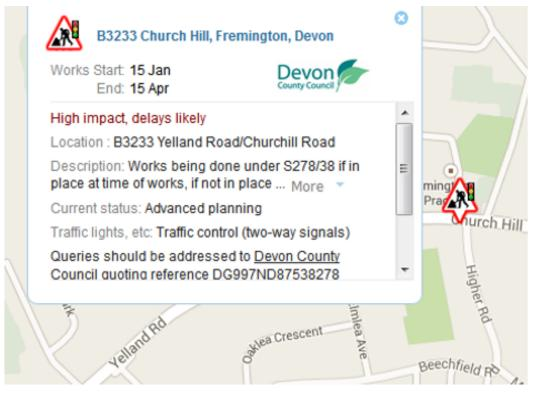
Devon Highways

Programmes

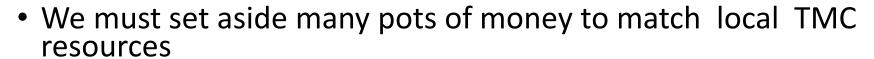
- https://roadworks.org/
- User Guide:

https://www.elgin.org.uk/sites/default/files/roadworks org user guide.pdf

- WHO is undertaking the work.
- WHEN it's due to commence / end.
- The LOCATION of the works.
- A DESCRIPTION of the nature of the works.
- The proposed method of TRAFFIC MANAGEMENT.
- The current STATUS of the works notice this could be advanced notification that they'll be taking place or if they're already happening.
- The streetworks NOTICE NUMBER.
- CONTACT DETAILS for those responsible for the works.



 We divide the funding into many different pots and allocate work to spend it



- We are not using all the data/local knowledge in the system
- We don't undertake an agreed process for checking work quality
- The work is split between functions and teams so its difficult to know the whole picture







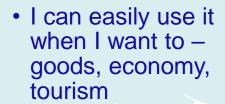


What Purpose "Keep m

"Keep me well, keep me healthy"







- Get it done at the same time
- Less inconvenience to the members of public
- I am most interested in the roads I travel on



- Understand the road condition in order to prioritise
- Fix the asset properly less visits, less repeat work with good workmanship
- Understand the whole asset
- Do right thing at the right time
- Prevent deterioration where possible
- Roads are safe

Testing new work principles

new duork n punciples We measure what matters We understand the whole road - all elements We understand the route We undestrund needs of locality and Involve them in decision making We use data and knowledge to make decisions about need for work We winimise disruption We won't over spend total fevenue brudget We do the right treatment at the right time We work with each other (and next to) 4 to take collective ownership of the work in loc We continuage IT now but will identify Improvements in the tuture based on what the nork needs.

Learning by working differently







Highways Permit Scheme

Dan Trump, Assistant Project Manager Devon Permit Scheme

In 2018, Cabinet approved Devon County Council to undertake consultation on a Streetworks Permit Scheme.

Last week Cabinet approved the implementation of the Permit Scheme

Devon County Council

What is a Streetworks Permit Scheme?

Current Noticing System



Page 30

Works Promoters

- 1. Notification
 - 2. Apply for License

DCC

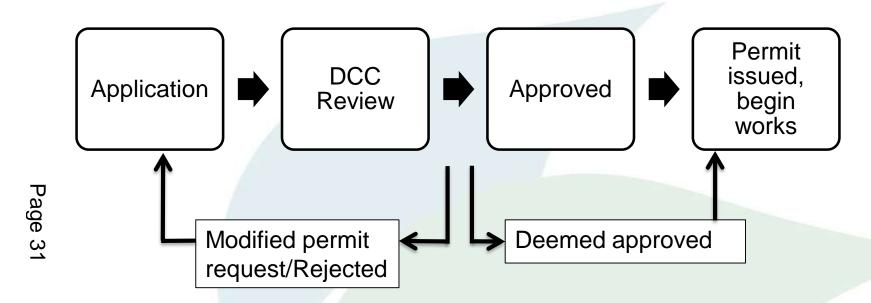
Road Works

There is currently no approval required from Devon CC

Minute Item 45

What will Change with Permits?





- All permits received where DCC do not respond will be deemed to be approved.
- All Permits are subject to a fee

Permits vs Noticing – Why Change?



Page 32

Poorly Planned Roadworks

- Delay & Disruption
- Additional Costs
- Environmental Impacts
- Noise
- Public Image

DCC has a statutory duty to coordinate works and reduce disruption.

Minute Item 45

Permits vs Noticing – Why Change?



- Supports DCC in their legal duties
- Self-financing scheme
- Offers parity for own works
 - Ability to place permit conditions
- Encourages positive behaviours
 - i.e. discount incentives

Permits vs Noticing – Why Change?



And finally.....

DfT have required all local authorities to strongly consider introducing a scheme in operation by April 2020.

Project Timeline



Informal
Consultation
May-Jul 2019

Software Testing Aug-Oct 2019 Formal
Consultation
(TRO)
Oct-Nov 2019

Go Live Mar 2020

Minute Item 45

What is the Scope?



Phase 1

Page

- March 2020 All Streets
- All Statutory Undertaker and Devon CC Highway Works

Phase 2

- March 2021
- A full review will be held, considering the introduction of other privately licenced works.

What will be included?



- Breaking up or resurfacing of any street;
- Opening of the carriageway or cycleway of traffic sensitive streets at traffic-sensitive times;
- Use of any form of temporary traffic control as defined in the Code of Practice
- Works that reduce the number of lanes available on a carriageway of three or more lanes;

Page 37

What will be included?



 Works with Temporary Traffic Regulation Order or notice, or the suspension of pedestrian crossing facilities;

Works with a reduction in width of the existing carriageway of a traffic-sensitive street at a traffic-sensitive time;

 Bar Holes which are used to detect and monitor gas leaks fall into the registerable category.

Permit Discounts



Collaborative Working

Trench Sharing

Traffic Sensitive Periods Additional Resource Evidence

Innovative Techniques

Page 39

Minute Item 45

Permit Fee discounts proposed to be 30% for one and 50% for two or more.

Permit Conditions



- Date Constraints
- Limits to days/times of day
- Working hours

 Material and Plant
 Storage
 - Road Occupation Dimensions
 - Traffic Space Dimensions

- Road Closures
- Light Signals and Shuttle Working
- Traffic Management Changes
- Work Methodology
- Consultation and Publicity
- Environmental

Minute Item 45

Devon Permit Scheme website



	ks Permit Sche		Devon County County	
Home	What is a permit scheme? Wi	ny are we introducing this?	Contact sa	
	Highways pe	rmit schen	ne consultation	
		otential permit scheme for tra	effic management. Here you will find information about the	
	Preliminary consultation		▼.	
	Formal traffic regulation ord	ler (TRO) consultation		
	Implementation of permit so	heme		
	News		<u> </u>	
	What is a permit	scheme?	Why are we introducing this?	

www.devon.gov.uk/workspermit-scheme

Devon County Council

Questions

Daniel.Trump@devon.gov.uk; 01392 383000